

PRECISION PROPERTY

FINISHED FLOOR LINE **MEASUREMENTS**

> 3626 E. PACIFIC COAST HIGHWAY | 2ND FLOOR LONG BEACH CA | 90804 T 562.621.9100 F 888.698.2966

WWW.PPMCO.NET

WORRY FREE RENOVATIONS

PREPARED FOR

CLIENT NAME

PROJECT TYPE

EXTERIOR ELEVATIONS

PROJECT NAME

COUNTRY CLUB

PROJECT ADDRESS

STREET CITY, ST 00000

SCALE 3/16" = 1'-0" 0000_ZZ APPROVED BY XX

DATE 00/00/2023

11of 15





ROOF PITCH LABEL (RISE/RUN)

PRECISION PROPERTY **MEASUREMENTS**

3626 E. PACIFIC COAST HIGHWAY | 2ND FLOOR LONG BEACH CA | 90804 T 562.621.9100 F 888.698.2966 WWW.PPMCO.NET



PREPARED FOR

CLIENT NAME

PROJECT TYPE

EXTERIOR ELEVATIONS

PROJECT NAME

COUNTRY CLUB

PROJECT ADDRESS

STREET CITY, ST 00000

SCALE 3/16" = 1'-0" project 0000_ZZ APPROVED BY XX

00/00/2023

12 of 15





ELEVATION - C





PRECISION PROPERTY
MEASUREMENTS

ROOF PITCH LABEL (RISE/RUN)

3626 E. PACIFIC COAST HIGHWAY | 2ND FLOOR LONG BEACH CA | 90804 T 562.621.9100 F 888.698.2966 WWW.PPMCO.NET



PREPARED FOR

CLIENT NAME

PROJECT TYPE

EXTERIOR ELEVATIONS

PROJECT NAME

COUNTRY CLUB

PROJECT ADDRESS

STREET CITY, ST 00000

for landscaping purposes (Cal. Bus. \$ Prof. Code §6727). All site plans created by PPM do not involve the determination of any property line, and as such do not constitute land surveying (Cal. Bus. \$ Prof. Code §66726-8727). In addition, PPM services and plans do not constitute all engineering (Cal. Bus. \$ Prof. Code §56702-6704 and thus should not be used for any studies or activitie defined as civil engineering (Cal. Bus. \$ Prof. Code §731). All filoor plans created by PPM are intended to used as a reference for design and construction and public plans are supplied to the services of the services

SCALE

3/16" = 1'-0"

PROJECT

OOOO_ZZ

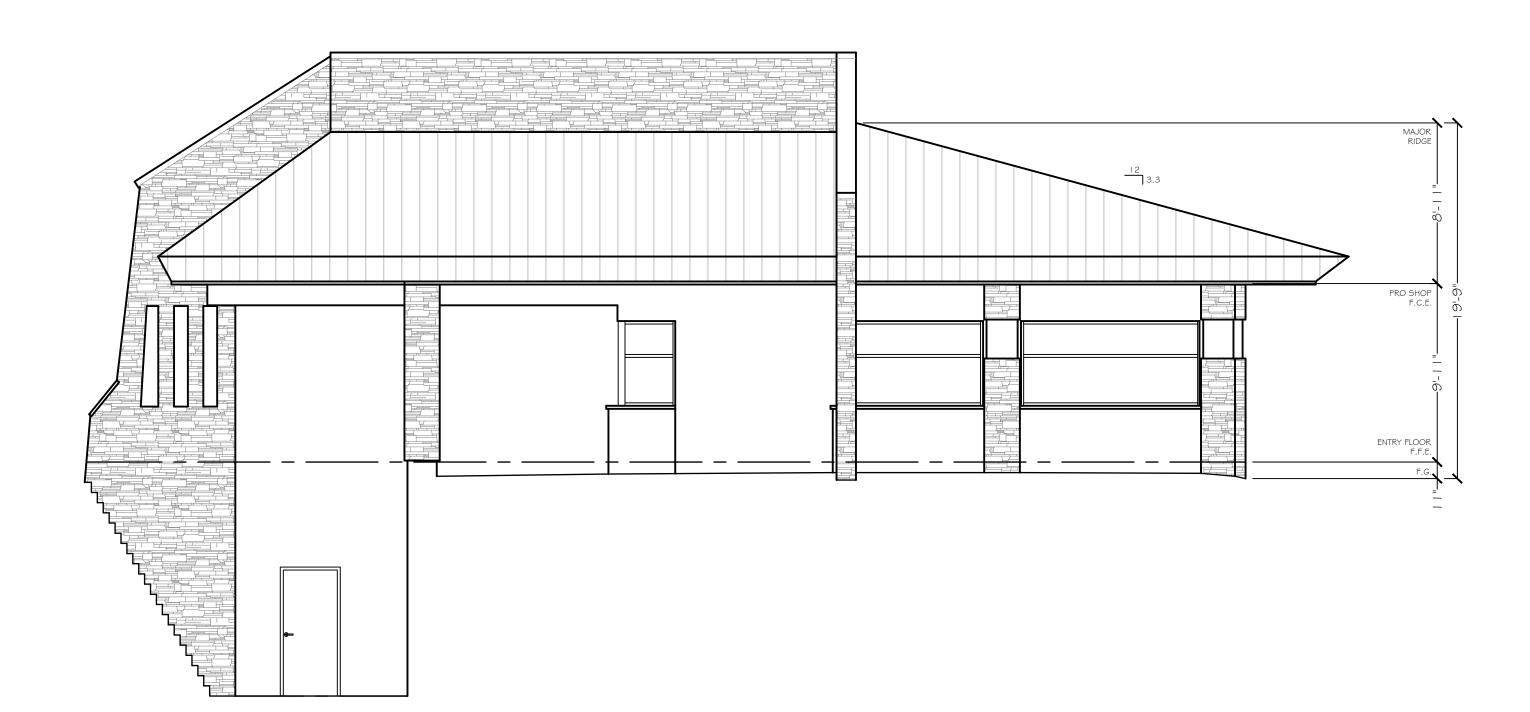
APPROVED BY

XX

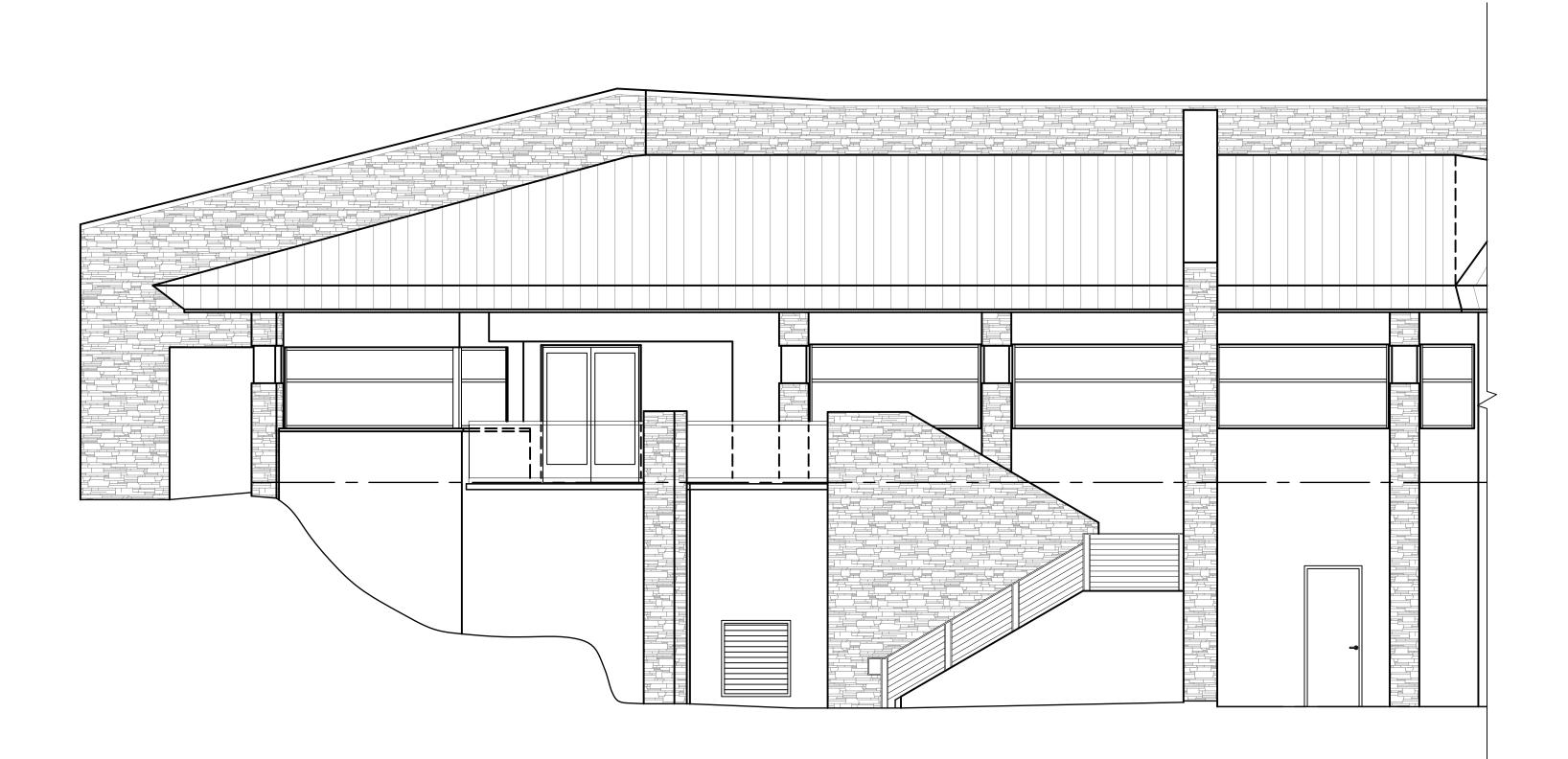
00/00/2023 SHEET 13 of 15



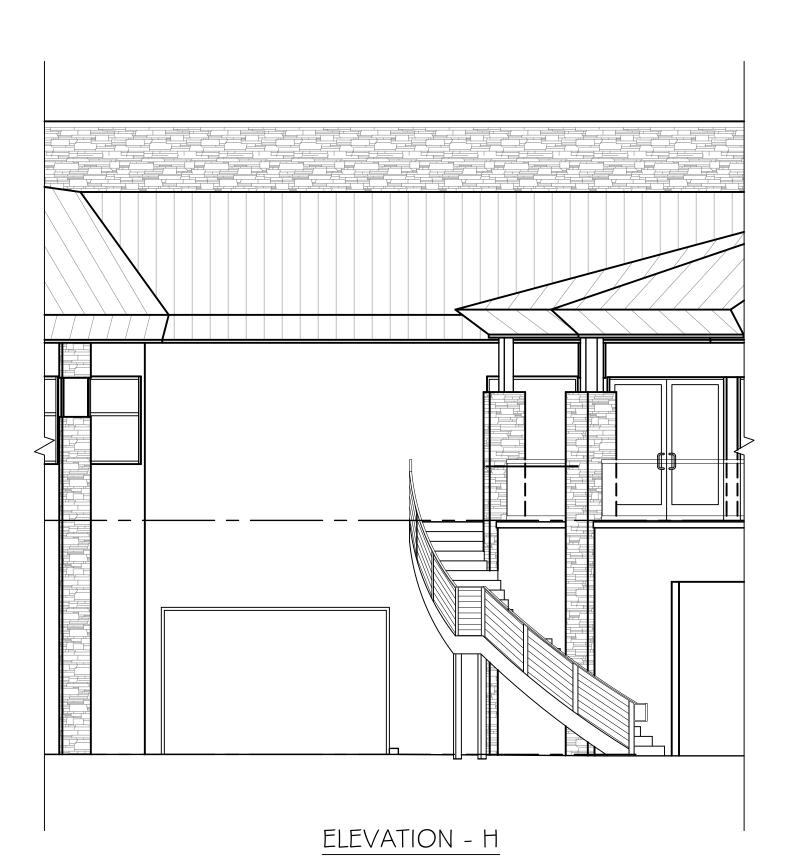
ELEVATION - E

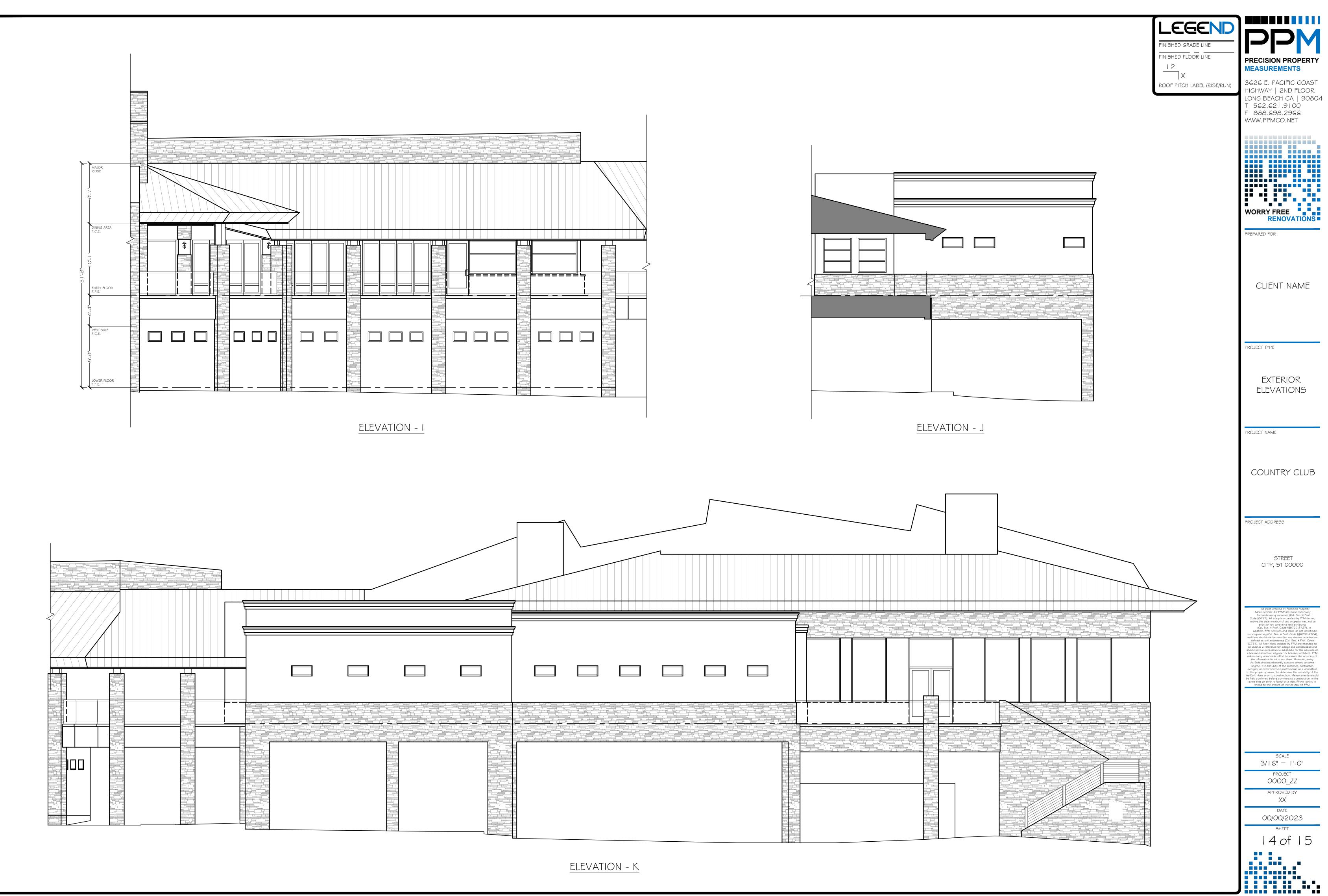


ELEVATION - F



ELEVATION - G





PRECISION PROPERTY

3626 E. PACIFIC COAST HIGHWAY | 2ND FLOOR LONG BEACH CA | 90804 T 562.621.9100 F 888.698.2966 WWW.PPMCO.NET



PREPARED FOR

CLIENT NAME

EXTERIOR ELEVATIONS

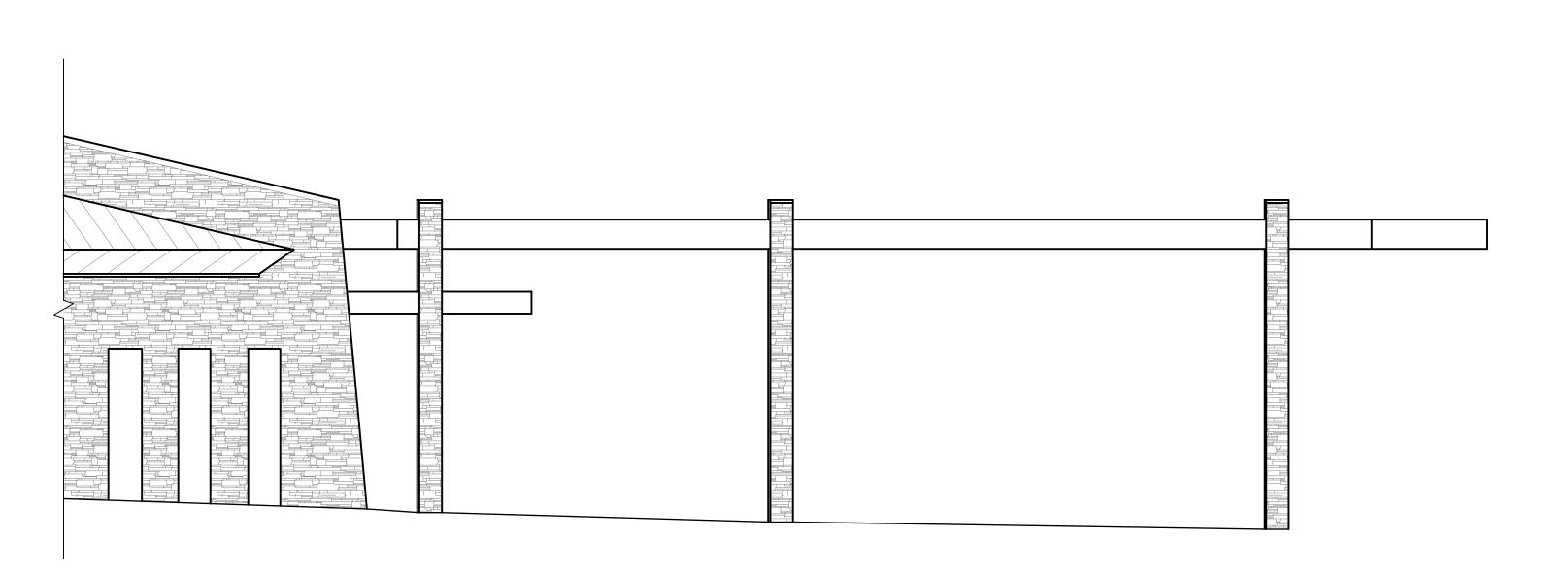
COUNTRY CLUB

STREET CITY, ST 00000

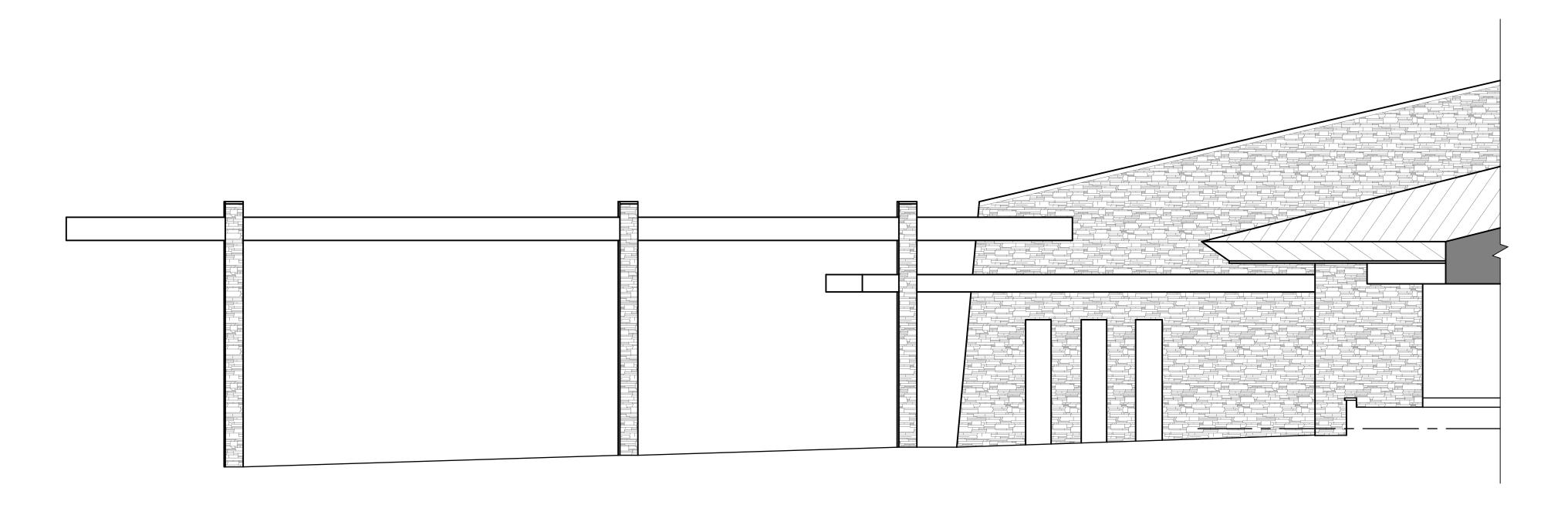
SCALE 3/16" = 1'-0" 0000_ZZ

APPROVED BY XX

14 of 15



ELEVATION - L



ELEVATION - M



ROOF PITCH LABEL (RISE/RUN)

FINISHED FLOOR LINE
PRE
12

PRECISION PROPERTY
MEASUREMENTS

3626 E. PACIFIC COAST
HIGHWAY | 2ND FLOOR
LONG BEACH CA | 90804

T 562.621.9100 F 888.698.2966 WWW.PPMCO.NET



PREPARED FOR

CLIENT NAME

PROJECT TYPE

EXTERIOR ELEVATIONS

PROJECT NAME

COUNTRY CLUB

PROJECT ADDRESS

STREET CITY, ST 00000

All plans created by Precision Property Measurement Ltd "PPM" are made exclusively for landscaping purposes (Cal. Bus. & Prof. Code §8727). All site plans created by PPM do not involve the determination of any property line, and as such do not constitute land surveying (Cal. Bus. & Prof. Code §86726-8727). In addition, PPM services and plans do not constitute vil engineering (Cal. Bus. & Prof. Code §96702-6704) at this should not be used for any studies or activities defined as coul engineering (Cal. Bus. & Prof. Code 6731). All floor plans created by PPM are intended to be used as a reference for design and construction and ould not be considered a substitute for the services o licensed structural engineer or licensed architect. PPM askes every reasonable effort to ensure the accuracy of the information found in our plans. However, every As-Built drawing inherently contains errors to some degree. It is the duty of the architect, contractor, esigner or other licensed professional, as a consultant to the property owner, to determine the suitability of the -Built plans prior to construction. Measurements shoulified confirmed before commencing construction. In event that an error is found on a plan, PPMS liability is event that an error is found on a plan, PPMS liability is event that an error is found on a plan, PPMS liability is event that an error is found on a plan, PPMS liability is event and the property of the

SCALE
3/16" = 1'-0"

PROJECT

OOOO_ZZ

APPROVED BY

XX

00/00/2023

15 of 15

